
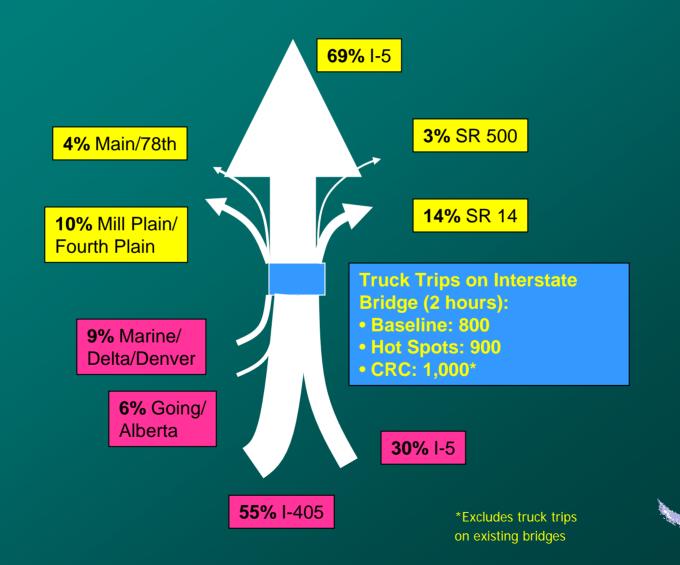

Existing PM Peak Northbound Truck Patterns Across the Interstate Bridge



Forecast 2020 PM Peak Northbound Truck Patterns Across the Interstate Bridge



Forecast 2020 AM Peak Southbound Truck Patterns Across the Interstate Bridge



Existing PM Peak Northbound SOV Patterns Across the Interstate Bridge

40% NW Clark Co.

24% SW Vancouver

33% N Portland

16% W. Mult. Co.

9% West Suburbs



7% NE Clark Co.

14% SE Clark Co.

8,600 SOV Trips on Interstate Bridge (2 hours)

20% NE Portland

4% SE Portland

3% East Suburbs

15% CBD

